



Figure 6.43 (sheet A) Viewpoint 12: East of Glespin (on A70) DOUGLAS WEST WIND FARM EXTENSION



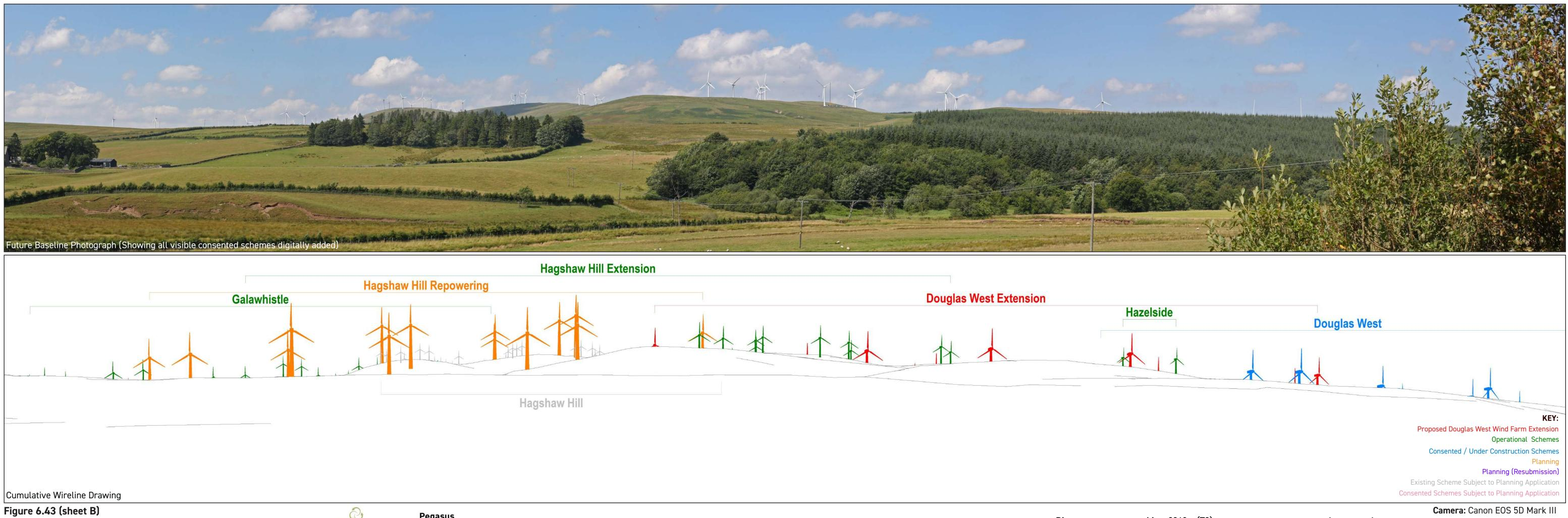


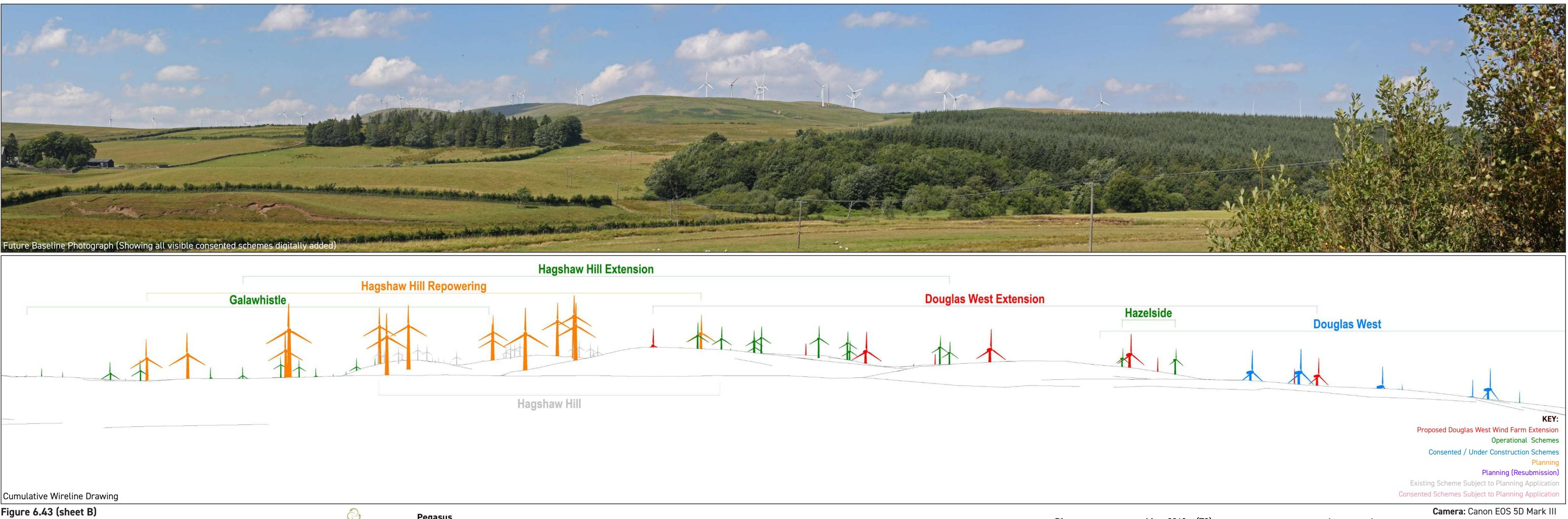
Viewpoint Information **OS Reference:** E 282035, N 628719 Ground level: 205m (AOD)

Distance to nearest turbine: 3240m (T9) Bearing to centre of photograph: 321°

Angle of view: 90° (cylindrical) Principal distance: 500mm

Camera: Canon EOS 5D Mark III Lens: 50mm Fixed Focal Lens Height: 1.5m Date & Time: 26/07/2018 12:00





Viewpoint 12: East of Glespin (on A70) DOUGLAS WEST WIND FARM EXTENSION




Viewpoint Information **OS Reference:** E 282035, N 628719 Ground level: 205m (AOD)

Distance to nearest turbine: 3240m (T9) Bearing to centre of photograph: 321°

Angle of view: 90° (cylindrical) Principal distance: 500mm

Lens: 50mm Fixed Focal Lens Height: 1.5m Date & Time: 26/07/2018 12:00



Viewpoint 12: East of Glespin (on A70) DOUGLAS WEST WIND FARM EXTENSION



OS Reference: E 282035, N 628719 Ground level: 205m (AOD)

Bearing to centre of photograph: 321°

Height: 1.5m Correct printed image size: 820 x 260mm

Date & Time: 26/07/2018 12:00



Figure 6.43 (sheet D) Viewpoint 12: East of Glespin (on A70) DOUGLAS WEST WIND FARM EXTENSION





Viewpoint Information **OS Reference:** E 282035, N 628719 Ground level: 205m (AOD)

Distance to nearest turbine: 3240m (T9) Bearing to centre of photograph: 321°

Angle of view: 53.5° (planar) **Principal distance:** 812.5mm Paper size: 841 x 297 mm (half A1) Correct printed image size: 820 x 260mm

Camera: Canon EOS 5D Mark III Lens: 50mm Fixed Focal Lens Height: 1.5m Date & Time: 26/07/2018 12:00